

City Council Chief Clerk's Office 402 City Hall Philadelphia, PA 19107

BILL NO. 090169		
Introduced March 5, 2009		
Councilmember DiCicco		
Referred to the Committee on Rules		

AN ORDINANCE

To amend the Philadelphia Zoning Maps by changing the zoning designations of certain areas of land located within an area bounded by Berks Street, Delaware River, Market Street and Interstate 95.

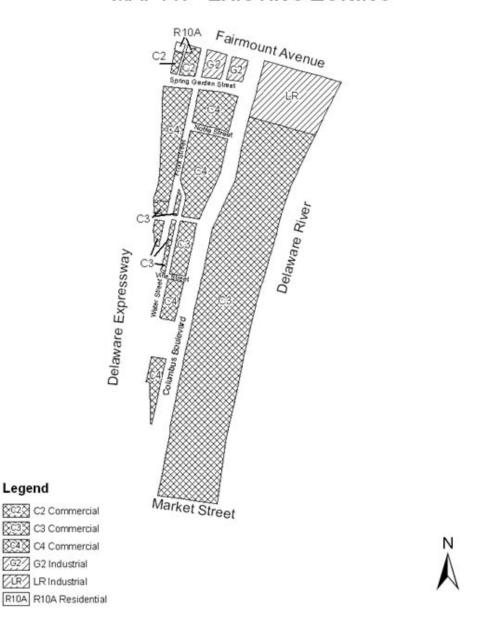
THE COUNCIL OF THE CITY OF PHILADELPHIA HEREBY ORDAINS:

SECTION 1. Pursuant to Section 14-103 of The Philadelphia Code, The Philadelphia Zoning Maps are hereby amended by changing the zoning designations of certain areas of land within an area bounded by Berks Street, Delaware River, Market Street and Interstate 95, from the existing zoning designations indicated on Map "A" set forth below to the zoning designations indicated on Map "B" set forth below.

SECTION 2. This Ordinance shall become effective immediately.

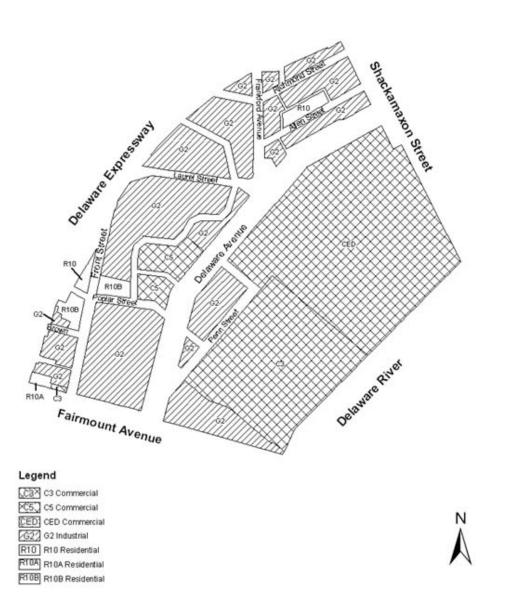
BILL NO. 090169 continued

MAP A1 - EXISTING ZONING



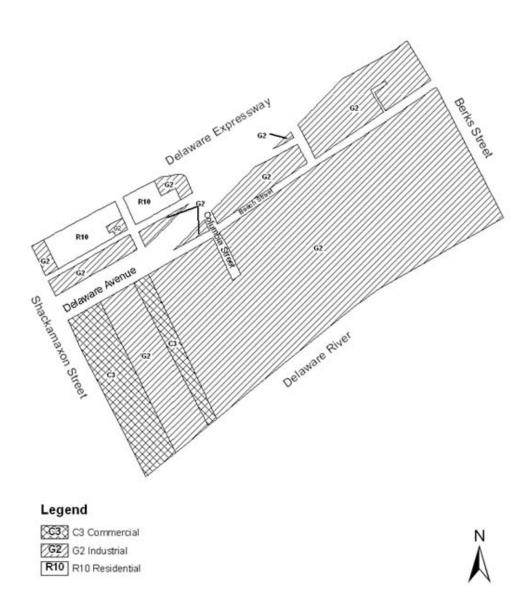
BILL NO. 090169 continued

MAP A2 - EXISTING ZONING



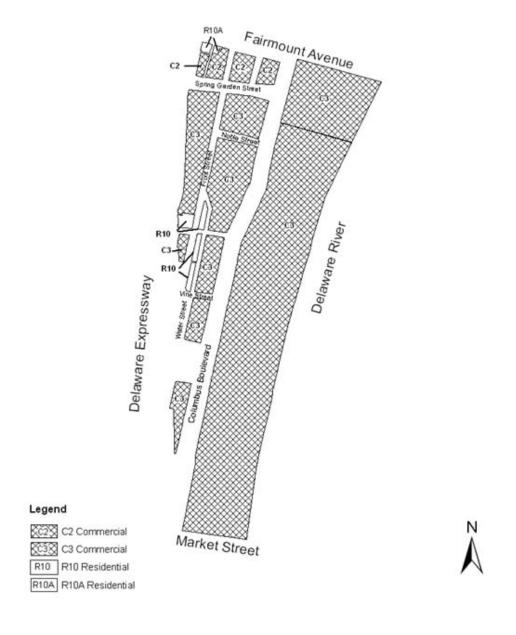
BILL NO. 090169 continued

MAP A3 - EXISTING ZONING



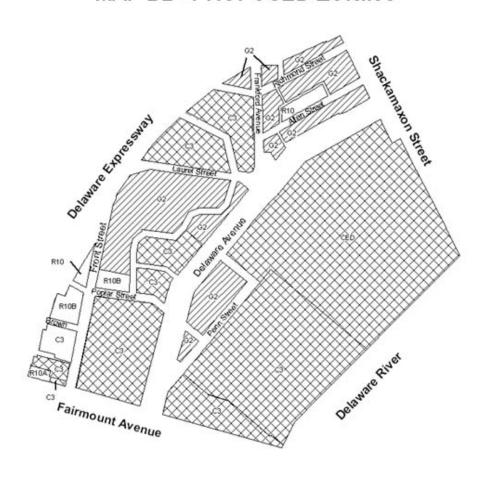
BILL NO. 090169 continued

MAP B1 - PROPOSED ZONING



BILL NO. 090169 continued

MAP B2 - PROPOSED ZONING



Legend

C3 C3 Commercial

C53 C5 Commercial

CED C5D Commercial

CED C5D Commercial

C52 G2 Industrial

C10 R10 Residential

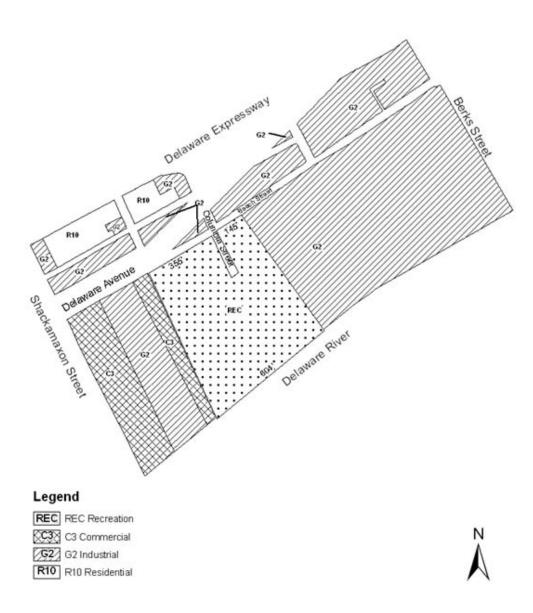
C10 R10 Residential

C10 R10 Residential



BILL NO. 090169 continued

MAP B3 - PROPOSED ZONING



BILL NO. 090169 continued		