A Civic Vision for the Central Delaware





10.16.2007

The Civic Vision for the Central Delaware represents a **generational challenge** to transform the physical, governance and regulatory landscape of the central Delaware at a critical juncture in our city's history; establishing a framework for urban excellence for generations to come.





vision

The vision calls for bringing existing neighborhoods to the river's edge with mixeduse development that extends the traditional Philadelphia street grid over and under I-95; the creation of new parks, trails and open spaces; and the creation of sound economic policies and development controls to enable the creation of a humane, walkable, dense urban waterfront.






Civic engagement

- 4,000 people attended events: riverfront walks, value sessions, principles sessions, best practices, charrette presentation
- project website with more than 2,500 subscribers
- over 100 news articles
- multiple briefings with developers



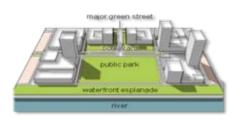
RETHINKING THE RIVER, WITH YOUR HELP







civic principles







- Reconnect the city to the river's edge
- Honor the river
- Design with nature
- Strike the right balance
- Take the long view
- Protect the public good
- Make it real, Philadelphia



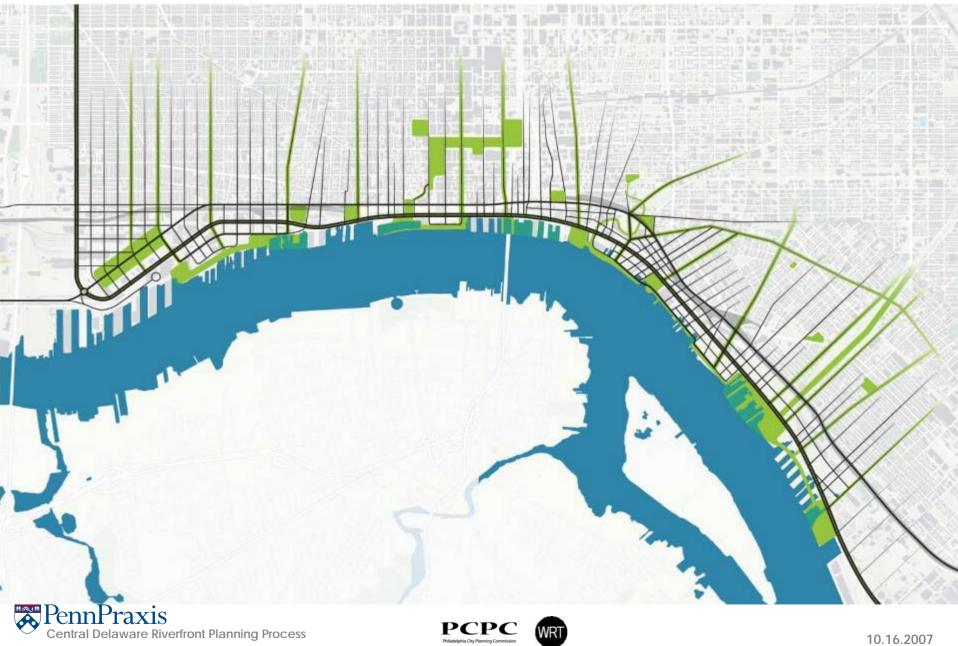


circulation framework

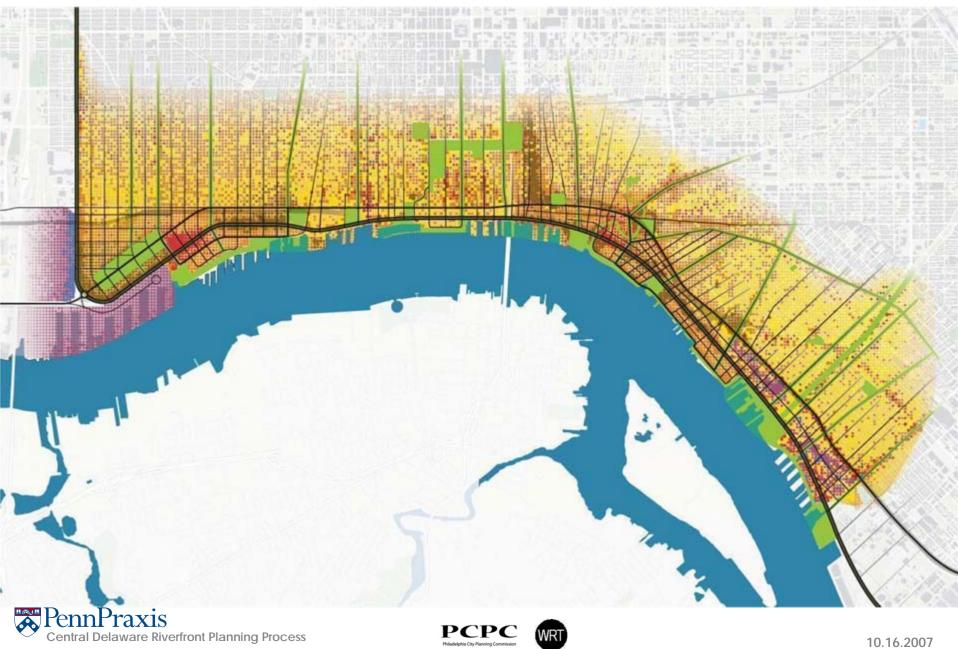




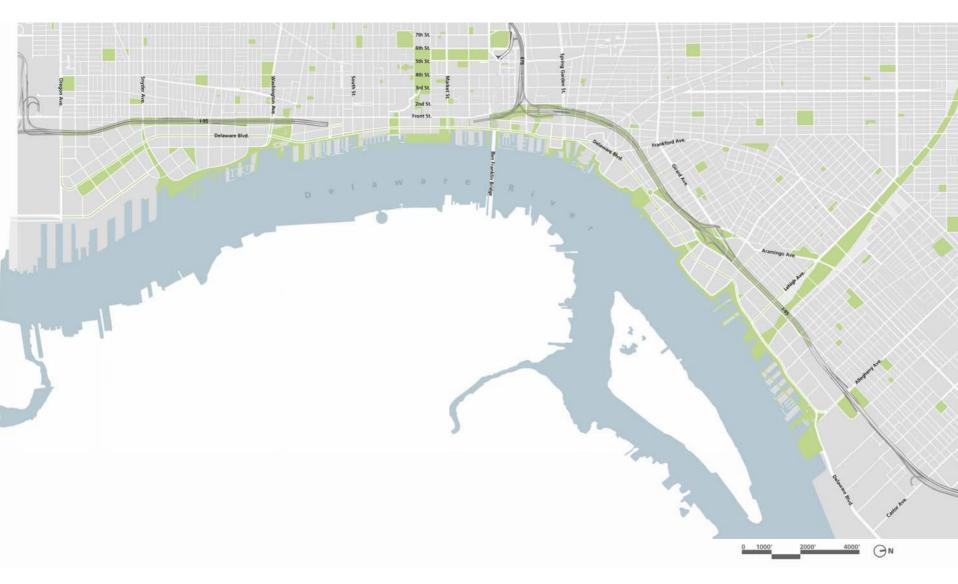
open space framework



development framework



vision plan framework







mixed-use development







southern area



southern framework



Central Delaware Riverfront Planning Process



central area



central framework





northern area



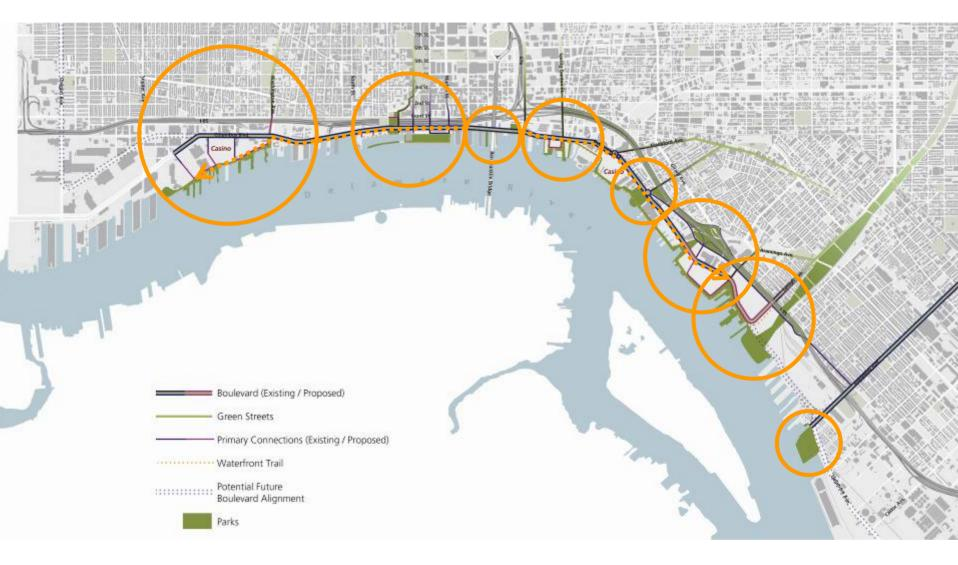


northern framework





short term potential







1. Improve Public Access

- Provide 100' setback from riverfront where possible
- Create a naturalized edge
- Improve the health of the river
- Create and enhance viewsheds
- Create a continuous riverfront trail
- Establish parks every 2000 feet
- Improve Penn's Landing





2. Connect the City to the River's Edge

- Create an urban boulevard and a complete street
- Plan, adopt, and plat the street grid
- Implement comprehensive traffic and transportation policy
- Integrate mass transit on Delaware Boulevard
- Capitalize on I-95 rebuild over 35 years





3. Improve Quality of Development

- Create and enforce interim zoning overlay and long-term zoning classification to codify the goals of the civic vision
- Encourage evolution of land use on large parcels
- Preserve natural and historical assets
- Plan for growth





4. Build on economic assets

- Innovative public infrastructure financing
- Build/No Build
- Integrate the working port
- Create relationships with anchor institutions in new neighborhoods
- City/state/federal collaborations





5. Ensure Sound implementation

- Execute early action projects
- Get phasing right
- Implement, manage, and oversee
- Nurture connections outside the central Delaware
- Work with incoming leadership





Public Presentation of Civic Vision for the Central Delaware

Wednesday, November 14, 2007

PA Convention Center

6:00 p.m.



